# 





## designing the WE

By cutting off the flow of investment to communities of color, Redlining was how structural racism was designed into our cities. It shifted segregation from superstructure to infrastructure. Redlining has never truly been undone.

Undesign the Redline exposes the history of Redlining, its lingering effect, and collective actions WE can take to build a new social and economic ecosystem that breaks its destructive bounds.

info@designingthewe.com 601 W. 26th Street, Ste. 325 New York, NY 10001 designingthewe.com

\_ \_ \_ \_ \_ \_ \_ \_



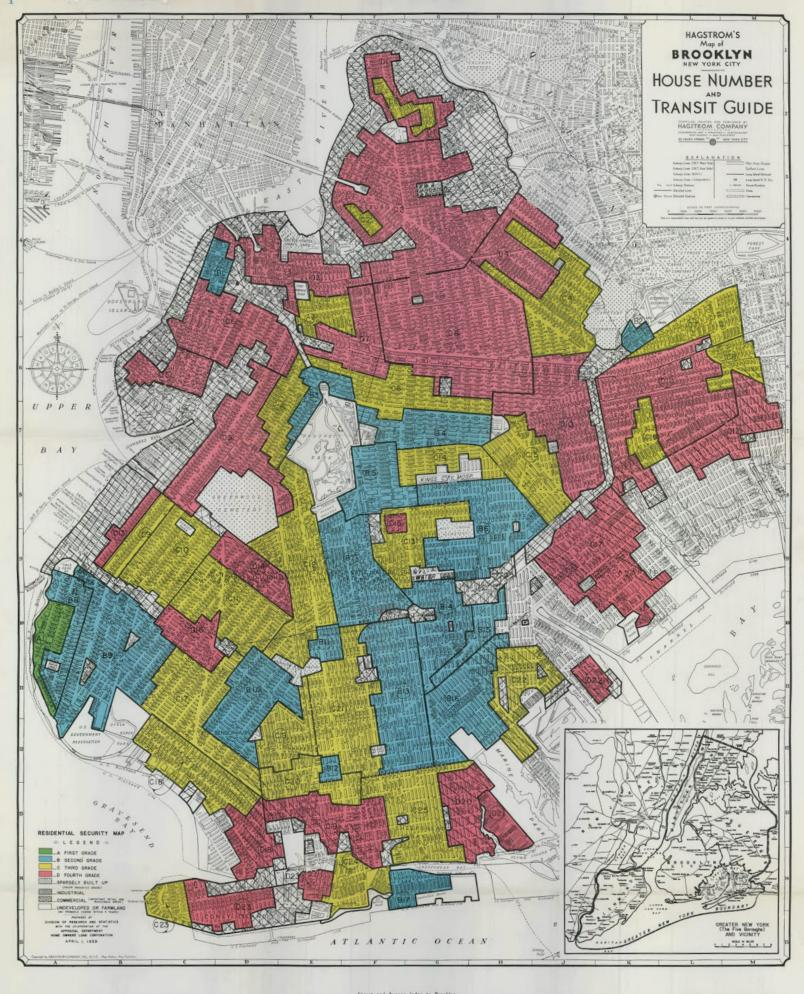
## REDLINE

riginally a federal policy, Redlining maps were introduced in the 1930s. The maps determined areas prime for investment and areas where no money would be lent. The neighborhoods where no investment would go were outlined in red. This shade was based almost entirely on race.

**Redlining was how structural** racism was designed into cities. It shifted segregation superstructure from to infrastructure; further isolating communities even while 'colored only' signs came down. Without access to banking, insurance or even healthcare, minorities were forced on a path of "urban decay." By many means, the city became a machine for reproducing a racially divided society. This type of systemic design alters what is possible in the decades to follow.

We still need to undesign Redlining. Today, even when money flows back into these zones, the tide of investment cannot raise all boats. It washes them away. Capital still does not reach minorities even as it pours into their neighborhoods: a legacy of lingering bias, living with the scarlet letter of redlining, and its cross-generational effects on income and ownership.

## REDLINING WAS HOW STRUCTURAL RACISM WAS DESIGNED INTO OUR CITIES. IT HAS NEVER TRULY BEEN UNDONE.





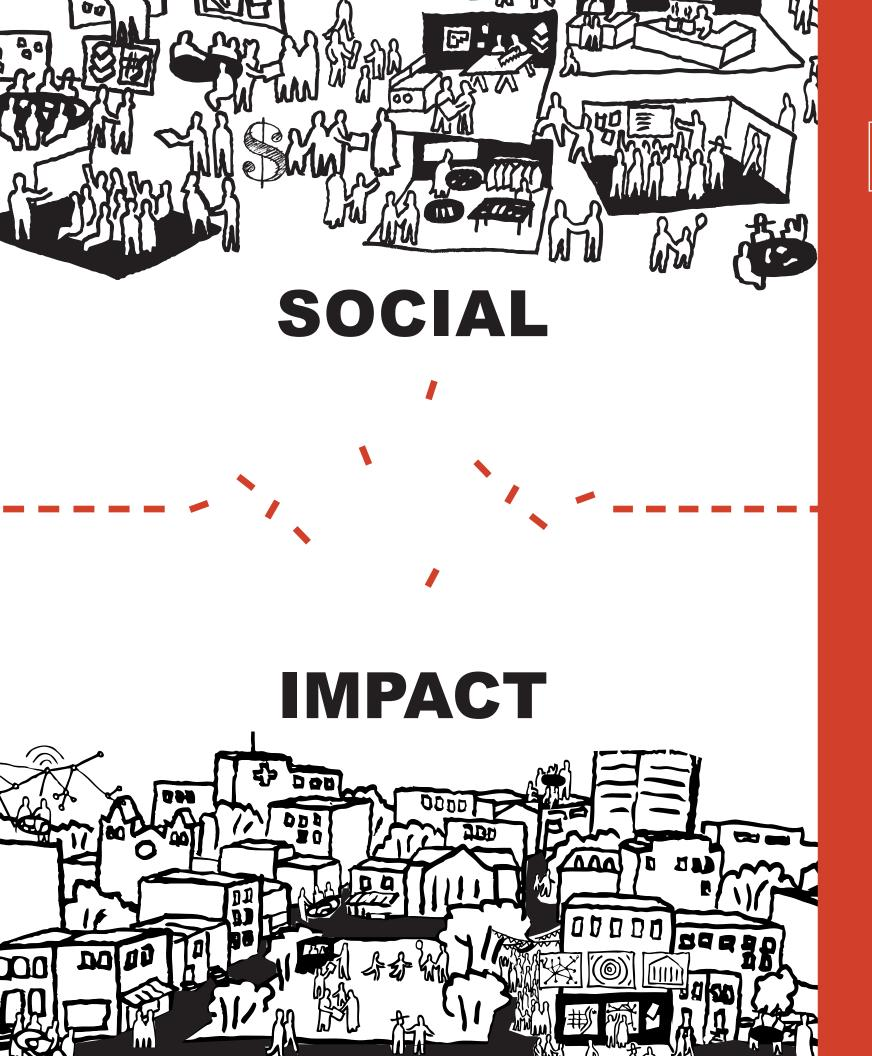
# UNDESIGN

e are connecting the people who have long endured the consequences of Redlining to a wider community of stakeholders, up to the social impact investment sector. WE (all of us) will design the opposite of a Redlining map.

Acting as a guide for a set of new relationships between these players, our map will show us a way out of the lines that have bound our mindset. In four places, over three years, this path to social renewal will be forged with actions, enterprises, exchanges and friendships, through a "WElab" process.

This process will bridge deep on-the-ground collaboration with the social impact sector, seeking to co-create and explain the new relationships this boundary crossing will require. Redlining is an underwriter of our "slow rolling crisis," we need a new social and economic ecosystem to undesign it.





# REGROUND

undesign Redlining, we propose to be active in four places for three years. Each of these places are different. Asbury Park is a seaside community divided by a rail track that remains a very literal **Redline.** Orange, NJ, is a postindustrial city once Redlined but trying to pull itself back. **East Tremont and Melrose in** the Bronx were once burning: they triumphed through, but now face an uncertain future as investment returns. And Bushwick, Brooklyn, which also burned after Redlining, is now in the midst of a wave of displacement as investment pushes minority communities out.

Each place knows something different about Redlining. By uncovering this knowledge and sharing it, WE can begin to understand what to do. This will require the involvement of diverse stakeholders and everyday people who have been on the frontlines of Redlining. They will know what to do best. It will also require communities, institutions, businesses, impact investors, local leaders, organizations and others who these new relationships will be made with.

Undesign the Redline aims to develop a "WElab" process of on-the-ground collaboration in these four places, display this activity in an interactive Living Archive, and co-create projects with new social and economic relationships to the social impact investment These projects sector. can range from parties to businesses, but they will share the goal of building a new social and economic ecosystem that breaks the bounds of Redlining and its lingering effects on income and ownership.

POSSIBLE SITES: ASBURY PARK ORANGE BRONX BROOKLYN



• ow do you make an unmap? This map, which will be a collection of new relationships generated in these four places, is like a score to an orchestra. We have been performing one set of relationships, a set that has been structurally rigged against us. Performing a new set of relationships will take practice. Building those social and economic relations into a working ecosystem will take collective brilliance.

We first need to relearn how to cooperate, and unlearn

how to mistrust each other in contested terrain. This leads to healthy collaboration. Then we need to redesign new strategies, enterprises, actions and sustainable relationships. We need to become creative: actively creating our world. Finally we need to coproduce real outcomes. We need to undesign decades of stalled progress with impactful results.

Through this WElab process, a new map will be produced: one that guides us firmly into the future we all know is possible.





COOPERATE healthy collaboration

### communities, institutions, businesses, impact investors, organizations

**ECOSYSTEM OF NEW RELATIONSHIPS** 





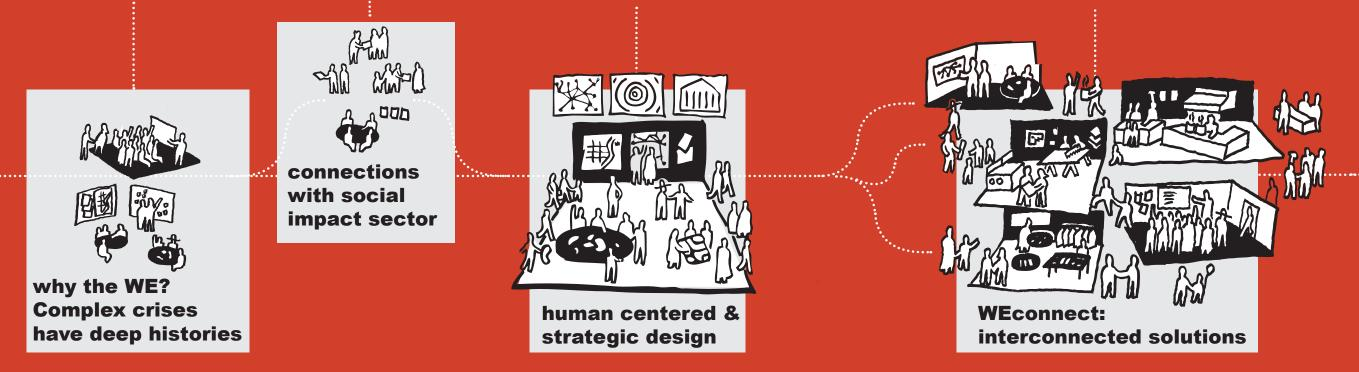


impactful results



## 

generate a living archive ................vetting and supporting diverse ideas......successful local projects and enterprises





move forward

A special thanks to Mindy Fullilove, whose guidance led to the crystallization of this project. It's always great to finally figure out what it is you're trying to do.

much love, Braden and April

